

Cambridge International Examinations

Cambridge International Advanced Subsidiary and Advanced Level

GEOGRAPHY 9696/22

Paper 2 Advanced Physical Options


May/June 2016

INSERT

1 hour 30 minutes

READ THESE INSTRUCTIONS FIRST

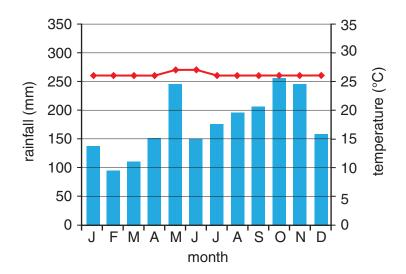
This Insert contains all the Figures and the Photograph referred to in the questions.



CAMBRIDGE International Examinations

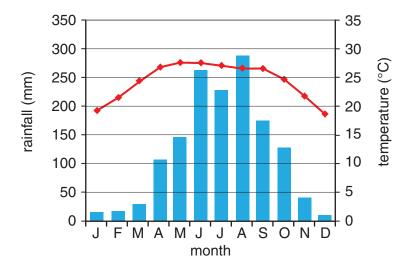
Fig. 1 for Question 1

Fig. 1A Climate graph for a humid tropical environment



Medan, Sumatra, Indonesia (Latitude 3.5°N, 25 m altitude, annual rainfall total 2125 mm)

Fig. 1B Climate graph for a seasonally humid tropical environment



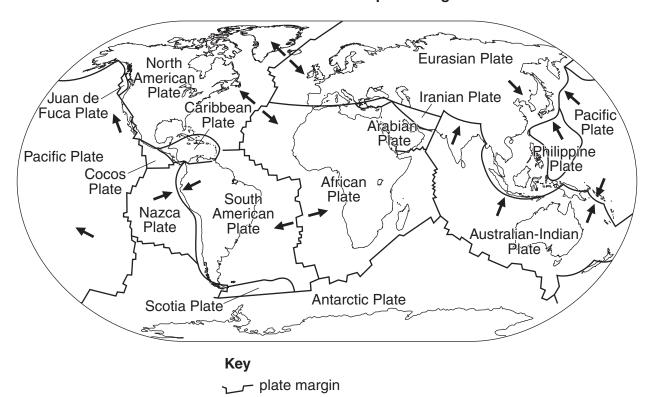
Luang Prabang, Laos (Latitude 19.8° N, 305 m altitude, annual rainfall total 1443 mm)

Photograph A for Question 3 Some coastal landforms



Fig. 2 for Question 5

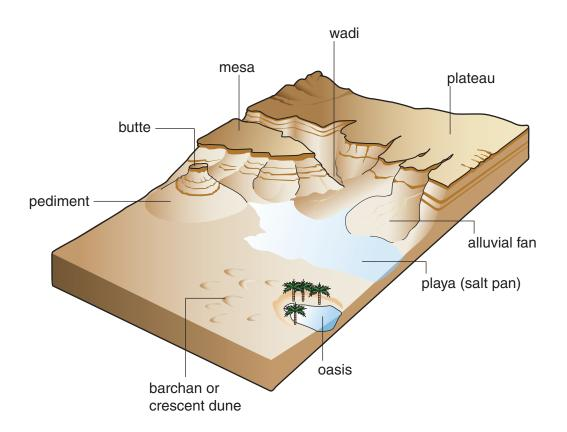
The distribution of tectonic plate margins



direction of plate movement

Fig. 3 for Question 7

Landforms in an arid environment



BLANK PAGE

BLANK PAGE

BLANK PAGE

Permission to reproduce items where third-party owned material protected by copyright is included has been sought and cleared where possible. Every reasonable effort has been made by the publisher (UCLES) to trace copyright holders, but if any items requiring clearance have unwittingly been included, the publisher will be pleased to make amends at the earliest possible opportunity.

To avoid the issue of disclosure of answer-related information to candidates, all copyright acknowledgements are reproduced online in the Cambridge International Examinations Copyright Acknowledgements Booklet. This is produced for each series of examinations and is freely available to download at www.cie.org.uk after the live examination series.

Cambridge International Examinations is part of the Cambridge Assessment Group. Cambridge Assessment is the brand name of University of Cambridge Local Examinations Syndicate (UCLES), which is itself a department of the University of Cambridge.