

UNIVERSITY OF CAMBRIDGE INTERNATIONAL EXAMINATIONS General Certificate of Education Advanced Subsidiary Level and Advanced Level

GEOGRAPHY

Paper 2 Advanced Physical Options INSERT

9696/02 October/November 2008

1 hour 30 minutes

READ THESE INSTRUCTIONS FIRST

This Insert contains all the Figures referred to in the questions.

This document consists of 5 printed pages and 3 blank pages.



Fig. 1 for Question 2

precipitation > evapotranspiration

superficial layer of dry and wet rapidly decomposing litter

dense root layer in top 25 cm; red sand/gravel with some staining from humus; shallow A horizon as organic matter does not accumulate

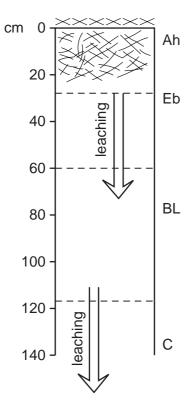
removal of iron and aluminium sesquioxides

a layer of iron-rich and aluminium-rich hydrated compounds; the laterite layer or horizon

seasonal changes in water table

deep C horizon of weathered bedrock; free drainage

silica removed from soil in solution



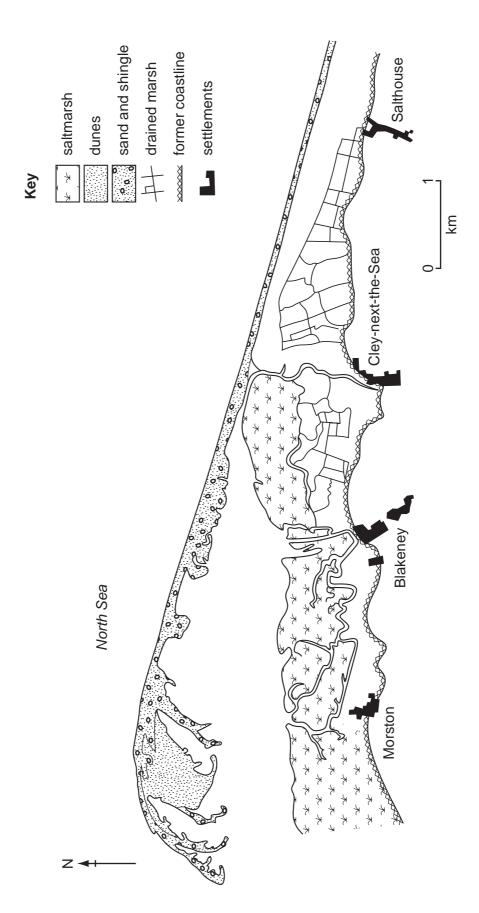
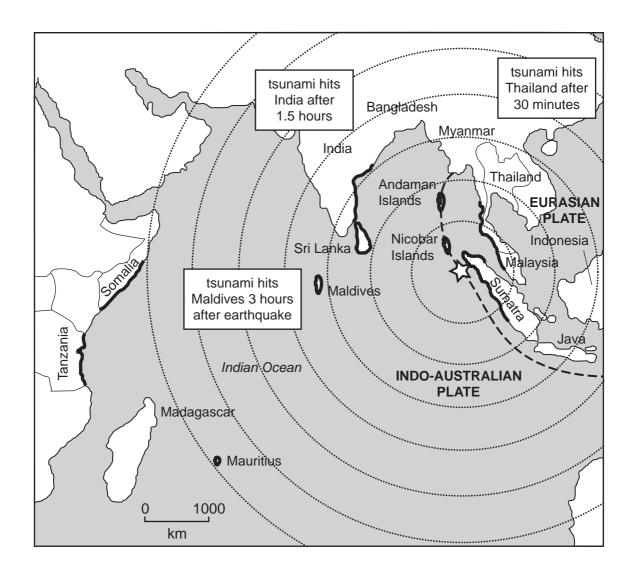


Fig. 2 for Question 4

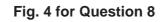
Fig. 3 for Question 6



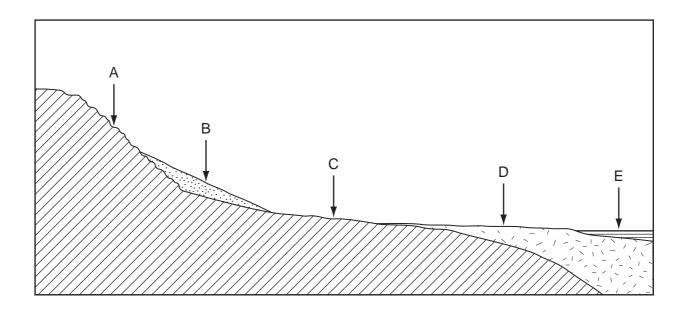
Key

- epicentre of major 9.0 earthquake
 (06.59 local time)
 plate margin
- - worst affected areas

seismic waves and tsunami generation



5



BLANK PAGE

BLANK PAGE

BLANK PAGE

Permission to reproduce items where third-party owned material protected by copyright is included has been sought and cleared where possible. Every reasonable effort has been made by the publisher (UCLES) to trace copyright holders, but if any items requiring clearance have unwittingly been included the publisher will be pleased to make amends at the earliest possible opportunity.

University of Cambridge International Examinations is part of the Cambridge Assessment Group. Cambridge Assessment is the brand name of University of Cambridge Local Examinations Syndicate (UCLES), which is itself a department of the University of Cambridge.